BIG OCEAN

ΤМ

A Network of the World's Large-Scale Marine Managed Areas





Giant Marine Reserves Pose Vast Challenges

Huge no-fishing zones might save widely traveled tuna and other species, but monitoring their effectiveness—and enforcing catch bans-will require new approaches

graphic data streaming into her computer coastal fish stocks, these vast new sanctuaries ing in much of the Coral Sea-at 989,842 from all over the world, including maps of are designed to protect high-seas ecosystems square kilometers, the biggest no-take zone plankton concentrations and water tempera-that include fish and other animals that rou-in the world. tures. Then, the analyst at GeoEye, a satellite tinely wander over huge territories. company headquartered in this Washington, D.C., suburb, sends reports to her clients, tists who are worried about overexploitation for tuna. Most of those stocks are now who are fishing vessel captains at sea. Each of the world's oceans. The reserves "are a depleted, and conservationists hope the report highlights otherwise invisible "hot real game-changer," says fisheries scientist sanctuary will help restore them. But comspots" where they might find concentrations Daniel Pauly of the University of British mercial fishers-who largely opposed the of valuable species such as tuna and sword- Columbia, Vancouver, in Canada. Fishing fish. "Our job is to make fishing vessels more fleets now have technology that allows them efficient," she says.

however, are becoming offlimits to such high-tech fish killers. Over the past 6 years, the United States, Australia, and the United Kingdom have created huge marine reserves that have banned fishing in more than 1.9 million square kilometers of ocean-an area equivalent to the size of Mexico. And more "megareserves" are on the way, with nations seriously considering plans to ban fishing in an additional 3.6 million square the next few years (see map).

day. Alyson Kauffman pores over oceano- mostly focused on small patches of coral or Ocean. Last year, Australia banned all fish-

to penetrate even remote, deep waters that Julio Moron of OPAGAC, the Spanish tuna



kilometers of marine habitat over Eye In the sky. Satellite images designed to help fishermen could also be used to spot poachers.

R FEBRUARY 2013 VOL 339 SCIENCE WWW. SO

8 FEBRUARY 2013 VOL 339 SCIENCE www.sciencemag.org President by AAAS

No go. New reserves are off-limits to comm-

ing boats, such as this tuna seiner in Micronesia.

notes. "There's an urgent need to replace them with big, manmade protected areas." Giant reserves are also posing unprecedented challenges to scientists and policy. makers, however. Researchers are struggling to design and fund studies that will enable them to monitor changes over vast areas and determine whether the reserves are actually helping to rebuild marine populations. And managers are trying to figure out how they can affordably enforce fishing bans in remote waters. Some environmentalists, meanwhile, fear that the push to create megareserves could become a charade if nations are allowed take credit for conservation without actually giving the new sanctuaries real protection.

The big three

Three giant reserves have so far attracted most of the attention. In 2006, then-President George W. Bush designated some 362,000 square kilometers around the Northwestern Hawaiian Islands as a U.S. Marine National Monument in which all exploitation would HERNDON, VIRGINIA—On a typical work- Unlike an older generation of preserves that around the Chagos Islands in the Indian

Of the trio, only the Chagos Islands The trend delights conservation scien- reserve had been heavily fished-primarily creation of the reserve-have their doubts. Speedy tuna can travel great distances, notes A growing number of those hot spots, once "served as refuges for a lot of fish," he fleet association headquartered in Madrid, so even a megareserve will have "have negligible effects on the pelagic [open-

ocean] ecosystem," he predicts. Mainstream marine biologists are more optimistic. Studies in the nearby Pacific have found that tuna there don't necessarily swim vast distances, so some scientists believe that some Chagos tuna could spend their entire lives inside the nearly 1000-kilometer-wide preserve. "Tuna don't migrate randomly," ays Heather Koldewey, a geneticist at the Zoological Society of London. "They stay near seamounts, islands, upwellings, and good feeding grounds-and the Chagos provide all these." Bruce Collette, a senior scien tist at the Smithsonian Institution's National nature International weekly journal of science

Published online 16 May 2011 | Nature | doi:10.1038/news.2011.292

News

Marine protection goes large

As the creation of giant reserves gains momentum, some fear such areas don't always conserve the habitats most in need.

Nicola Jones

The past five years has seen a spurt in the creation of giant marine protection areas, including a 320,000 km²marine reserve announced earlier this month in Australia.

"Now we have a competition for politicians to see who can have the biggest one," said Daniel Pauly of the University of British Columbia in Vancouver, Canada, at the



Huge marine reserves are cheaper to run and more effective at conserving species than small ones. NOAA

start of the Society for Conservation Biology's 2nd International Marine Conservation Congress in Victoria, Canada, on Saturday.

The trend has put smiles on the faces of conservationists, who say that large reserves are the fastest way to bulk up protected areas, and are cheaper to manage per unit area than smaller ones to boot. But they add that there is still a long way to go to achieve current targets, and caution that the most recent reserve has protected the "wrong" parts of the ocean.

Ocean grab

The rush to create giant conservation areas was started by former US president George W. Bush, who created the record-breaking

640

The Nature Conservancy

Cool Green Science

Follow us on Twitter
 Blog RSS feed
 Get Blog Email Updates

ft.

About

Bloggers

Q. Search

New Study: Marine Protection Goals Are on Target, But Still Not Enough



Visitor snorkeling over coral reef in a marine protected area (MPA) of Kimbe Bay, Papua New Guinea Photo © Mark Godfrey

According to a new report led by Nature Conservancy scientists and policy experts, the number of marine protected areas (MPAs) has increased fivefold in the last 10 years and the world is actually on track to meet its goal of protecting 10% of the oceans by 2020.

Sounds like something to shout from the rooftops, right? Not quite, say the authors. Instead, they want the marine conservation community to see this as an opportunity for reassessment: A call-to-action to step up and look beyond the numbers.

"It's certainly progress and we should celebrate that," says Mark Spalding, a Conservancy marine scientist and lead author on the report. "But there's a lot of nuance behind these targets. More than that, is 10% really what we should be fixated on?"

The study — developed in conjunction with the UNEP World Conservation Monitoring Centre and published in the Ocean Yearbook — assessed the state of ocean protection efforts to date and provides recommendations for how to achieve real success for the future. The authors reviewed 10,280 MPAs, covering 8.3 million square kilometers or 2.3% of the world's ocean area, and found:

A small number of large MPAs are responsible for much of the global growth: The 20 largest MPAs account for 60% of the entire global MPA coverage, with an increasing trend to cover remote and off shore areas.

Authors			
10	Bob Lalasz	30	Mark Spalding
10	Chris Helzer	19	Matt Miller
30	Christina Kennedy	W	Peter Kareiva
10	Craig Leisher	10	Rebecca Benner
39	Darci Palmquist	*	Sally Palmer
10	Dayna Gross	10	Sophie Parker
30	Eddle Game	16	Stephanie Wear
30	Jon Fisher	10	Timothy Boucher
30	Marci Bortman	10	Vera Agostini

What is Cool Green Science?

Most projections say at least 9 billion people will be alive on Earth come 2050 – putting tremendous pressures on the natural systems that we all rely on for survival and prosperity.

Cool Green Science is where Nature Conservancy scientists and science writers discuss and debate how conservation can help meet those challenges head on -- in partnership with you, of course. You'll also find photos, videos and dispatches from our fieldwork, book reviews, raves and groans about new research, natural history accounts, oitizen science opps, and much much more -- including stuff about critters that are just cool.

Cool Green Science is managed by Matt Miller, senior science writer for the Conservancy, and edited by Bob Lalasz, its director of science communications. Email us your feedback.

Editors' Choice



Matt Miller: Big Fish: Return of the Alligator gar Alligator gars were persecuted and eliminated for crimes they didn't commit. A new conservation effort is bringing them back.

SUPPORTERS

" The 20 largest MPAs account for 60% of the entire global MPA coverage, with an increasing trend to cover remote and off shore areas."

Epost & new forum topic 1 Submit an item to the Literature Litrary 1 Share content video and resource HOME - NEWS & BLOGS - BLOGS Large, meaningless MPAs divert attention from policies that could really make a difference

News & Blogs || Literature Library || Community || Videos || Resource Center || Jobs & Funding



Home

Contribute

About Us

Thursday, February 14, 2013 - 1:23pm By anonymous

The great race to establish the world's biggest MPA is on. You would be forgiven for thinking that this management tool establishing vast areas where fishing of any type is prohibited - is the carefully considered best solution to a carefully

Software Tools

Most of the largest MPAs are established by opportunity - a flagrant example of "a solution desperately seeking a problem". When that problem has not much to do with over-fishing or destructive fishing, that inconvenent truth is shrugged away. Big MPAs grab attention and attract donors. What donor would not want to be associated with the word's biggest MPA, especially if the designation is done so quickly and so deliciously cost-effectively?

After all, assessments take time! And harnessing the social science needed to guide planning (and to predict outcomes) takes even more. Determining what levels of which uses are appropriate to particular ecosystems sucks up considerable resources, and harnessing that information to create a systematic and strategic plan for management takes even more. Then there is the unfortunate reality check of 'will it fly?', which can set planners back even further as they make the adjustments needed to ensure that the resulting MPA - if that is really the best solution to the problems described - does not jon the legon list of paper parks.

Who has time for all that?!

Big international NGOs, long driving the use of MPAs, inadvertently created this race. Complicit governments, keen for a big win-win, fueled the madness. Smaller NGOs that are invested in careful planning, in working with communities or across a wide range of stakeholders, and painstakingly amassing the social and natural science base for a designation (processes that require time, negotiation, and compromise) find themselves unable to compete. And the dull work of planning authorities and regional bodies is stopped dead in its tracks as they get their budgets slashed - shame on them for not being innovative, taking risks, coming up with splashy proposals to 'fully protect' thousands of square kilometres from those nasty fisherment (Never mind that some of those very same governments prop up those nasty fishermen with perverse subsidies, or that all of us have a role in perpetuating the great instable wave of consumer demand - not just for seafood but for food in general, farmed with feed and fertilizer drawn from the pundered seas.)

In a perfect world, perhaps, none of this would matter. We could have the humungous MPAs in all their glory, and forgive their nability to address the real and pertinent issues those ecosystems face, because we could say (as many have, even here on OpenChannels) that drawing attention to these paces is inherently good, and tacking large-scale industrial and commercial fisheries at the scale they operate justifies the end. Even if there is precous little chance that the regulations can be enforced (in vast open ocean areas where fishing is going on), or are even needed (in vast ocean areas where it is not).

DETRACTORS

"Most of the largest MPAs are established by opportunity – a flagrant example of 'a solution desperately seeking a problem'."

PRESENTATION OUTLINE

- Introduction on Large-Scale MPAs
- Big Ocean Purpose and Activities
- Unique Challenges of Large-Scale MPAs
- Continuing Trends and Interest
- Benefits & Opportunities for Large-Scale MPAs
- 2013-2014 Priorities

PIONEER LARGE MPA: GREAT BARRIER REEF

Great Barrier Reef Marine Park (1975)



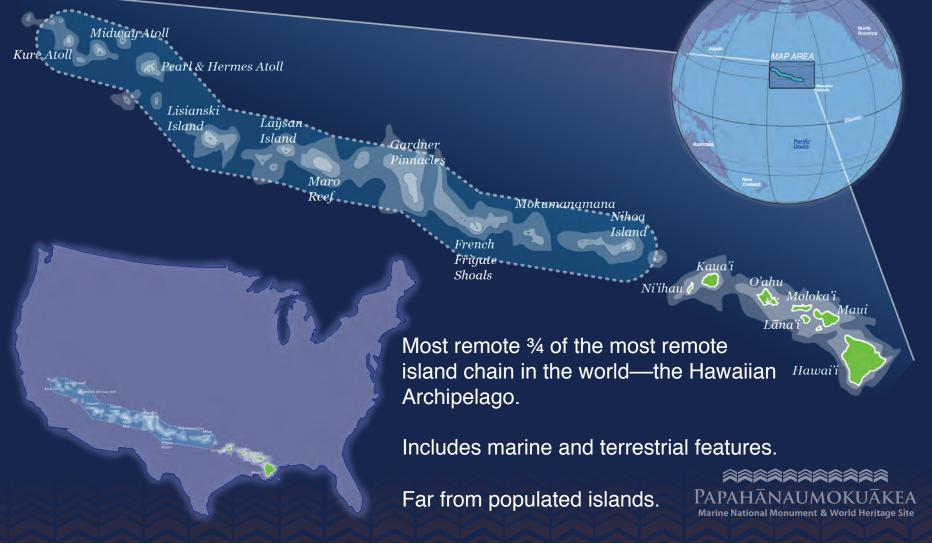
- > 2,000 km long (extends over 14° of latitude)
- GBRMP Low water mark seawards
- 344,400 sq km
- Federal jurisdiction (but jointly managed)
- Multiple-use World Heritage Area

FIRST FULLY REMOTE LARGE MARINE PROTECTED AREA

Papahānaumokuākea Marine National Monument (2000/2006)



PAPAHĀNAUMOKUĀKEA Marine National Monument & World Heritage Site



"Our Sea of Islands": A Regional Forum Honolulu, Hawai'i



















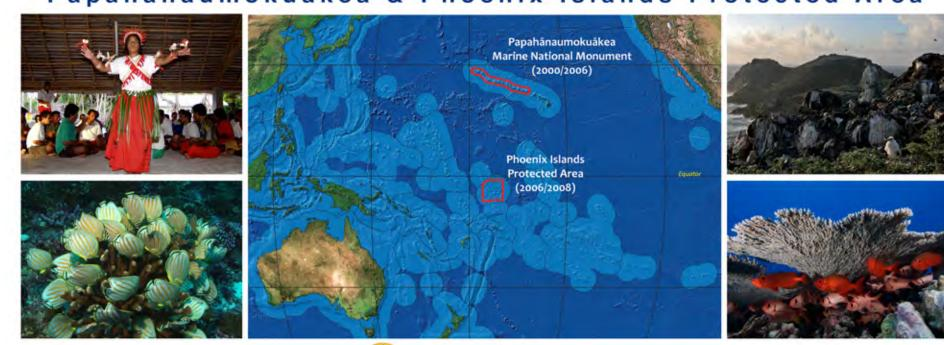


PRIMARY OUTCOME

- International Communique':
 - Strengthen Traditional Knowledge, local management, and customary rights and practices
 - Drive science and management according to local/regional needs and incorporate local knowledge
 - Build indigenous capacity
 - Foster peer learning exchanges across Oceania
 - Build support for Pacific MMAs
 - Support World Heritage; promote global recognition of cultural seascapes



SISTER~SITES Papahānaumokuākea & Phoenix Islands Protected Area

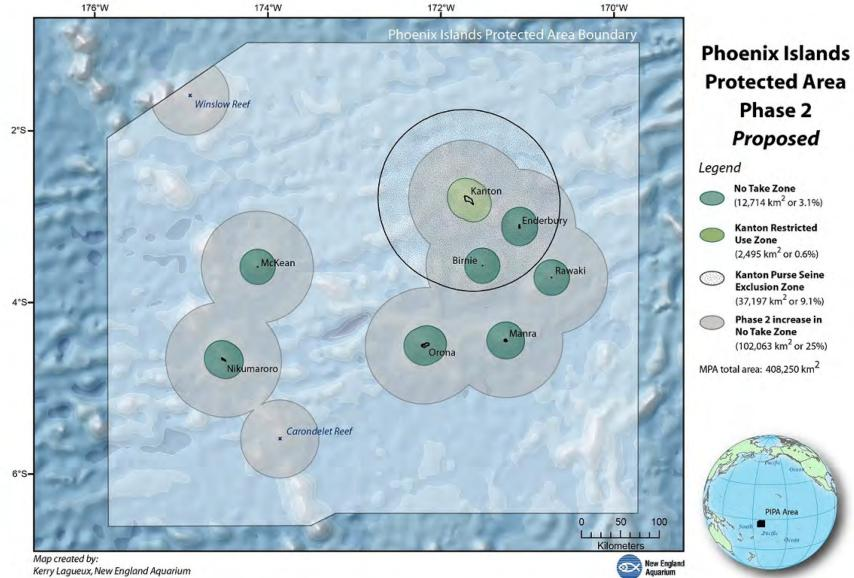




PAPAHÄNAUMOKUÄKEA Marine National Monument

PHOENIX ISLANDS

Phoenix Islands Protected Area (2006/2008)

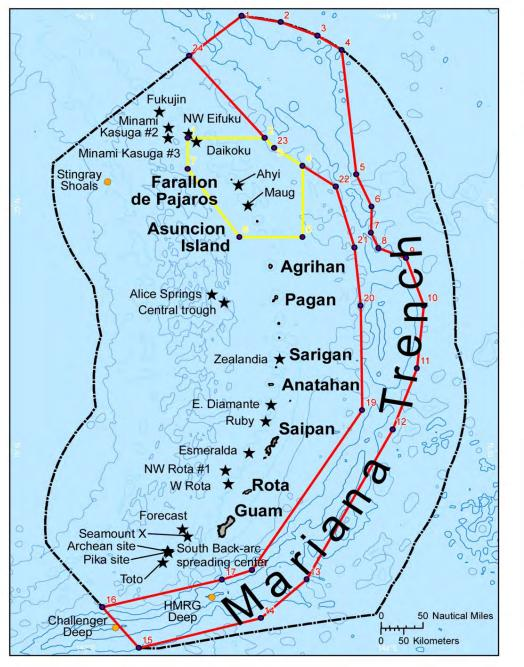



Kerry Lagueux, New England Aquarium

MARIANA TRENCH

Marianas Trench Marine National Monument (2009)

Mariana Trench Marine National Monument








Sources: NOAA Coral Reef Conservation Program NMFS Coral Reef Ecosystem Division NESDIS NGDC NOS/CCMA Biogeography Branch OAR Pacific Marine Environmental Lab

BIOT MPA (CHAGOS)

BIOT Marine Protected Area (2010)





TOWARD FOSTERING PEER LEARNING



December 6, 2010 Honolulu, Hawai'i

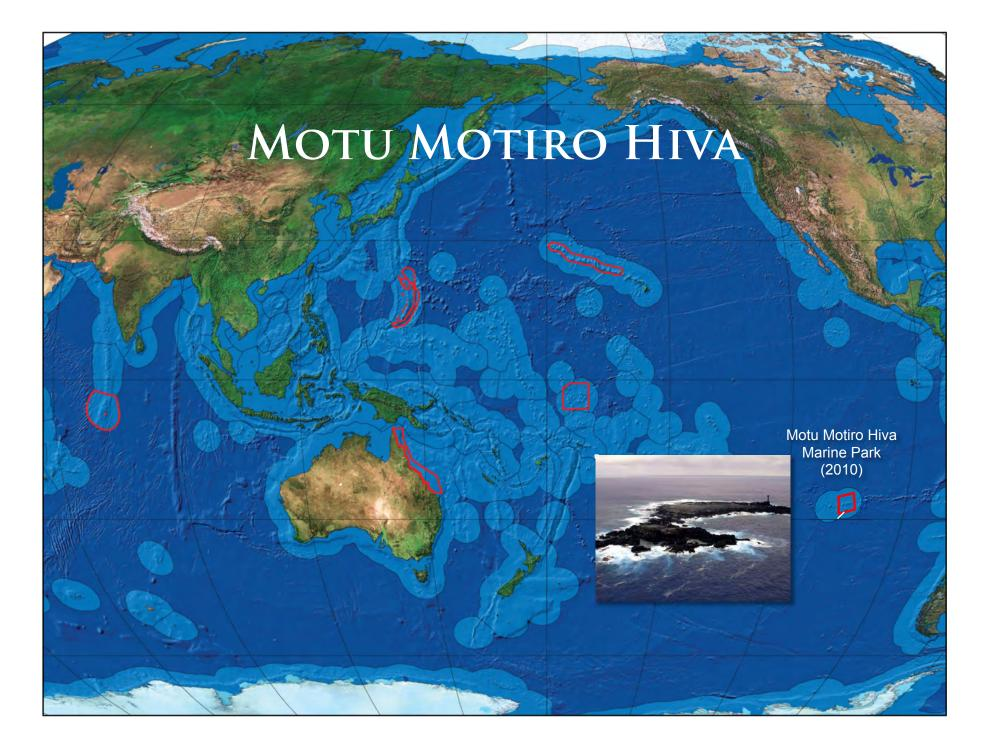
- First ever gathering of managers from the world's largest MPA/ MMAs
- Outlined the purpose and objectives
- Produced Communiqué on value of Large-Scale MPA/ MMAs

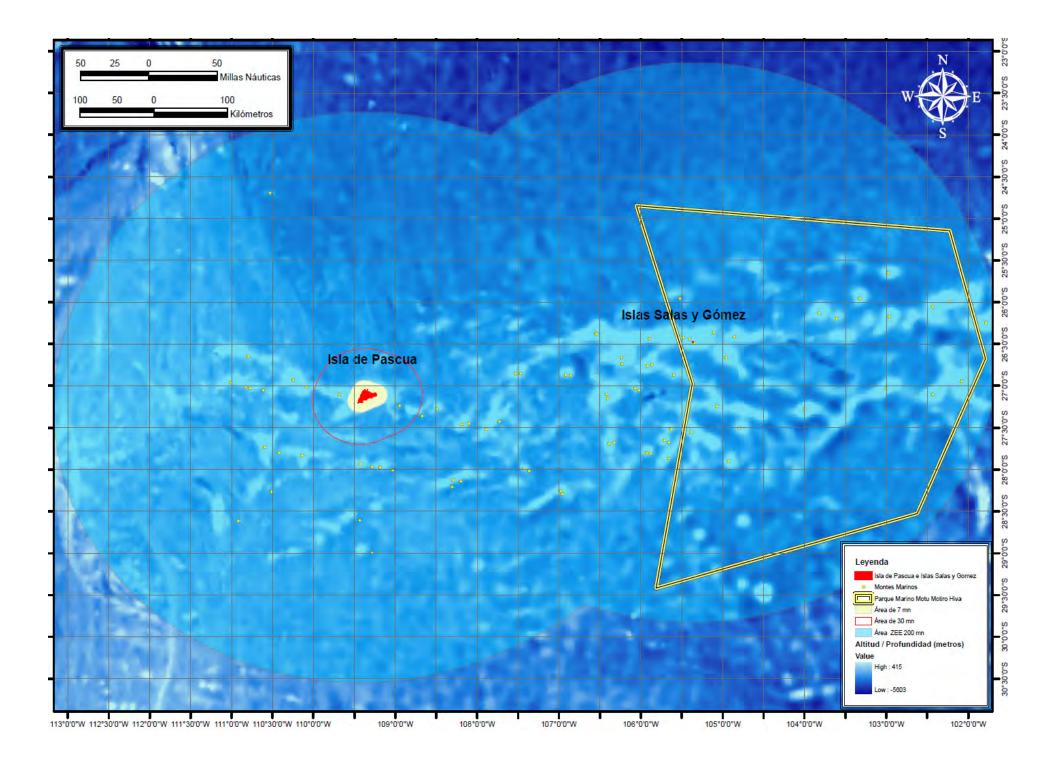


BIG OCEAN: EARLY "LARGE-SCALE" DEFINITION

"A marine conservation area over 100,000 miles² (258,998 kilometers²) in size that is <u>actively managed</u> for protection across the entire geographic boundary of the site.

For our purposes, the term does not apply to geographic designations of habitat, foraging areas or harvest restrictions that are not also accompanied by a corresponding management regime, agency or consortium of agencies."





BIG OCEAN A Network of the World's Large Scale Marine Managed Areas

Monument 🔊 (2009)

British Indian Ocean Territory MPA (2010)

Marianas Trench **Marine National**

Papahānaumokuākea **Marine National Monument** (2000/2006)

Phoenix Island Protected Area (2006/2008)

Great Barrier Reef Marine Park (1975)

Motu Motiro Hiva **Marine Park** (2010)



Founding Big Ocean sites represent more than 2.3 million km² (approx. 900,000 mi²) of ocean ecosystems—roughly the same size as the Mediterranean Sea

INTRODUCTION: RATIONALE TO 'GO BIG'

- 1. Call for ecosystem-level management
- 2. Complementary approach to smaller-scale MPAs
- 3. A need to protect remote marine areas
- 4. A need to protect and perpetuate cultural heritage and traditions
- 5. Call to increase marine protection efforts

CHALLENGES: UNIQUE TO LARGE-SCALE SITES

- Large = Expensive, Remote = complicated
- Threats are global, beyond management control
- Enforcement and surveillance

BIG OCEAN

- Too large to fully survey and understand
- Large-scale designations challenge current status of ocean management typically governed by single-sector interests

COMPOUNDING CHALLENGES: 'REMOTENESS FACTORS'

- Costs and logistical challenges increase dramatically when the area is not only large, but far from operational centers and resources
- Maintaining community/public support and consistent awareness about places far from population centers

FOUNDING GOALS & AIMS

A network of managers and scientists of the world's Largest marine protected areas (MPAs).



Goal:

 "To work together and learn from one another to improve the effectiveness of our management efforts."

Three Specific Aims:

- Learning (improve management practice)
- Knowledge (increase science & understanding
- Communication (internal & external)

NETWORK PURPOSE EARLY PROPOSED ACTIVITIES

- Sharing experiences, information, and tools
- Peer-to-peer (manager) learning exchanges
- Joint scientific research for management application
- Development and testing of new technology (e.g., remote surveillance and enforcement)
- Support and mentoring to less experienced management teams by more experienced ones
- Support to decision-maker inquiry regarding the unique challenges and opportunities of large-scale MPAs



MEETING NO.2



- Developed 18 month work plan
- Established committees on planning, enforcement, research
 - First academic presentation at international conference

May 13, 2011 · Victoria, B.C. in conjunction with the 2011 International Marine Conservation Congress

MEETING NO.3 ~ THINK TANK



December 1-4, 2011 Auckland, New Zealand

In conjunction with 2011 International Congress on Conservation Biology

Invited Cook Islands, New Zealand
 & AAMP to participate

 Developed outline for shared research agenda for large-scale sites Initiated development of an international guidebook on large-scale MMA management

MEETING NO.4

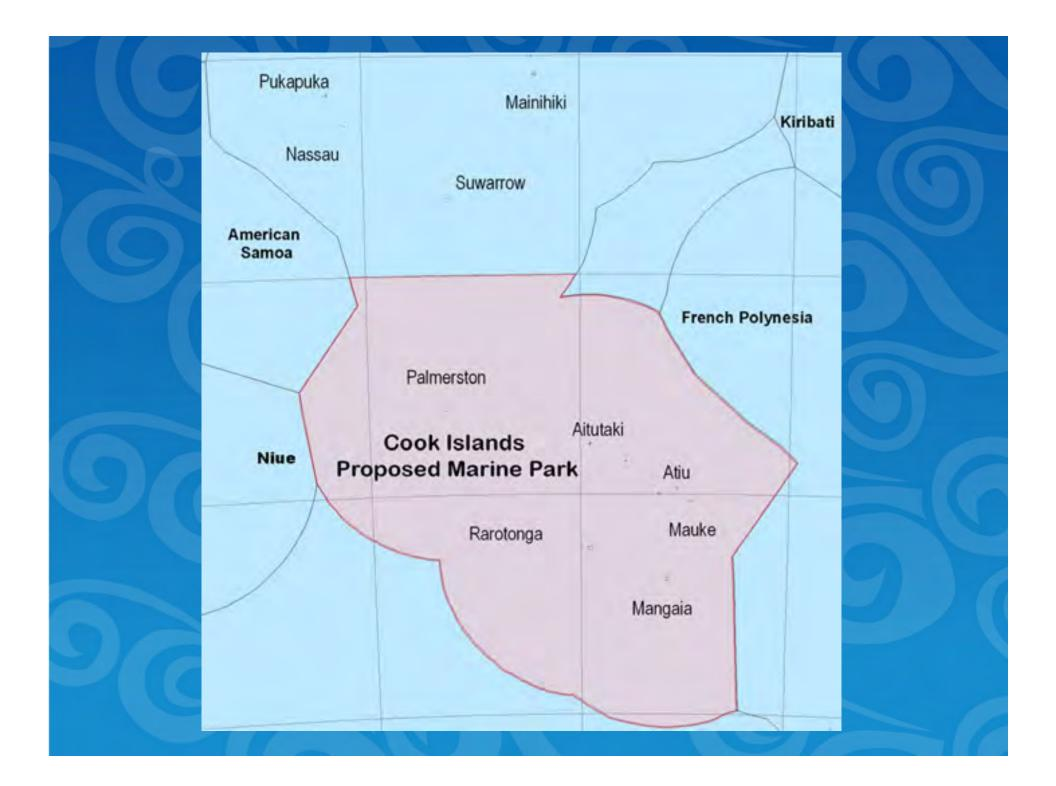


September 5, 2012 Jeju, Republic of Korea

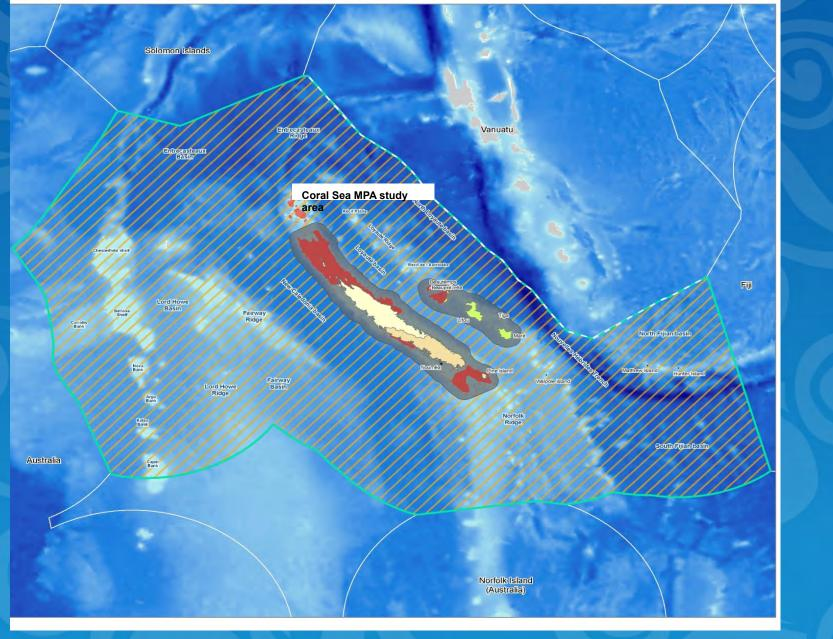
In conjunction with the 2012 IUCN World Conservation Congress

- Agreed to develop a international guidebook on large-scale and aim to partner with IUCN-WCPA
- Formally invited Cook Islands to join

- Approved shared research agenda
- Submitted first fundraising proposal
- Established Learning Network



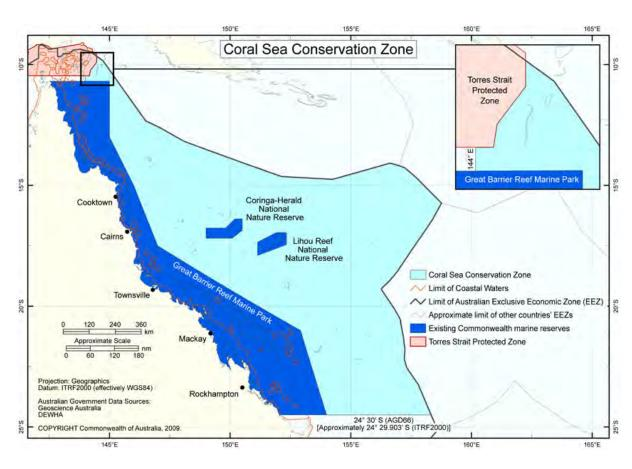
NEW-CALEDONIA Coral Sea Marine Protected Area Project



CORAL SEA CONSERVATION ZONE (CSCZ)

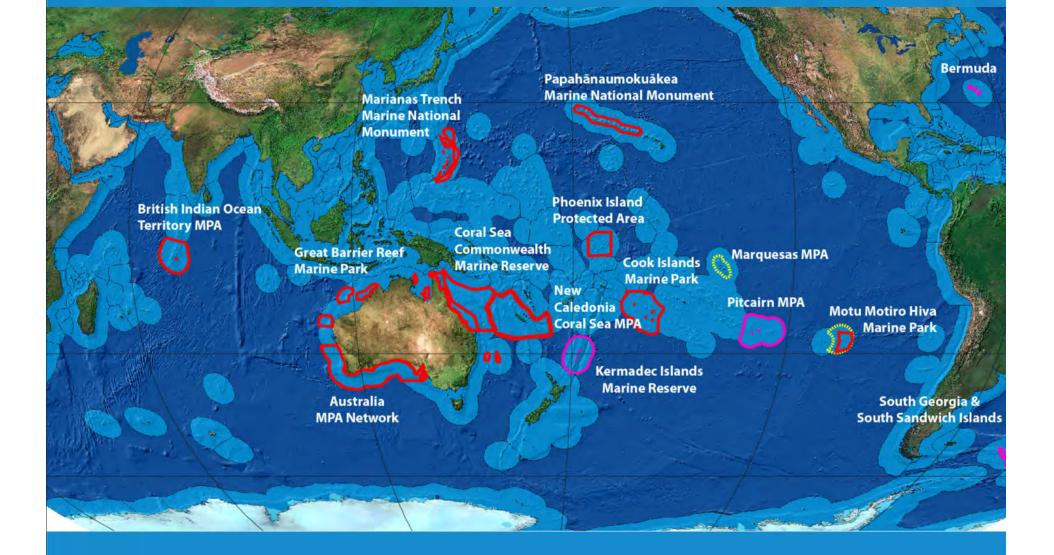
The Coral Sea Conservation Zone covers around 972,000km² of Australian waters and seabed east of the Great Barrier Reef Marine Park, out to the edge of Australia's Exclusive Economic Zone.

The CSCZ is managed by the Marine Division of DSEWPAC





THE TREND CONTINUES



Research Agenda for Large-Scale MPAs

BIG OCEAN

A Shared Research Agenda for Large-Scale Marine Protected Areas

- Published in February 2013
- Addresses unique research challenges and needs of large-scale MPAs
- Has initiated collaborative research projects across sites
- BIOT and PMNM collaborative research expedition in February-March 2013





BENEFITS & OPPORTUNITIES: ACCOMPLISHMENTS TO DATE

- Hosted four business meetings
- Developed a shared 18 month work plan
- Hosted Marine Think Tank on research 'at-scale'
- Published Shared Research Agenda for Large-Scale MPAs
- Developed outline for a Managers' Guidebook
- Conducted joint research cruise between BIOT & PMNM
- Presented Workshop & Knowledge Café on large-scale MPAs
- Expanded the network adding the Cook Islands Marine Park

BENEFITS & OPPORTUNITIES: 2013-2014 PRIORITIES

Partner with IUCN on a Managers' Guidebook

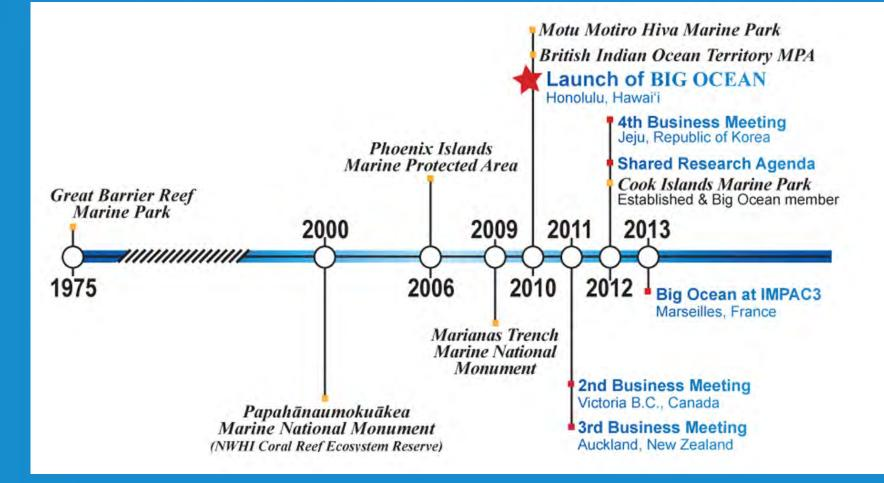
Draft document to be completed in 2013
Final document to be completed in 2014

 Hold 5th Business Meeting in conjunction with IMPAC3 in Marseille, France

Continue progress on Shared Research Agenda

Solicit partners and funding to support network activities

GENEALOGY OF BIG OCEAN



MEMBER SITES

Marianas Trench Marine National Monument

British Indian Ocean Territory MPA

> Great Barrier Reef Marine Park

Papahānaumokuākea Marine National Monument

Phoenix Island Protected Area

> Cook Islands Marine Park

Motu Motiro Marine Park

Collectively, Big Ocean member sites currently encompass 3.2 million km² (1.2 million mi²) of ocean —twice the size of the Gulf of Mexico.

www.BigOceanManagers.org

info@bigoceanmanagers.org