Marine Protected Areas Center Update


MPA Federal Advisory Committee June 2, 2015





Executive Order 13158


- Develop and implement a scientifically based, comprehensive national system of MPAs representing diverse U.S. marine ecosystems, and the Nation's natural and cultural resources
- Improve MPA coordination, stewardship and effectiveness
- Support, not interfere with, agencies' independent exercise of their own existing authorities.

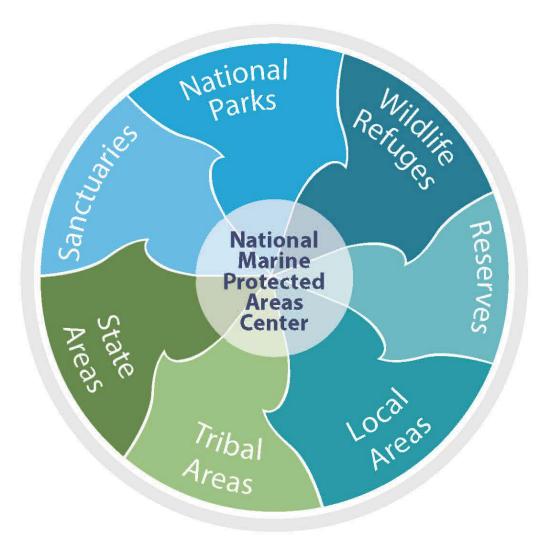


MAR

National Marine Protected Areas Center

- Established by MPA Executive Order in partnership with DOI to coordinate and strengthen US MPA programs (federal, state, tribal, local)
- Located within NOAA's Office of National Marine Sanctuaries
- Strong focus on partnerships within and beyond government





Building and Strengthening MPAs and Networks

Areas of Expertise:

- Capacity building
- Communication and engagement
- Information & Tools
- Policy/Strategy
- Engaging Internationally



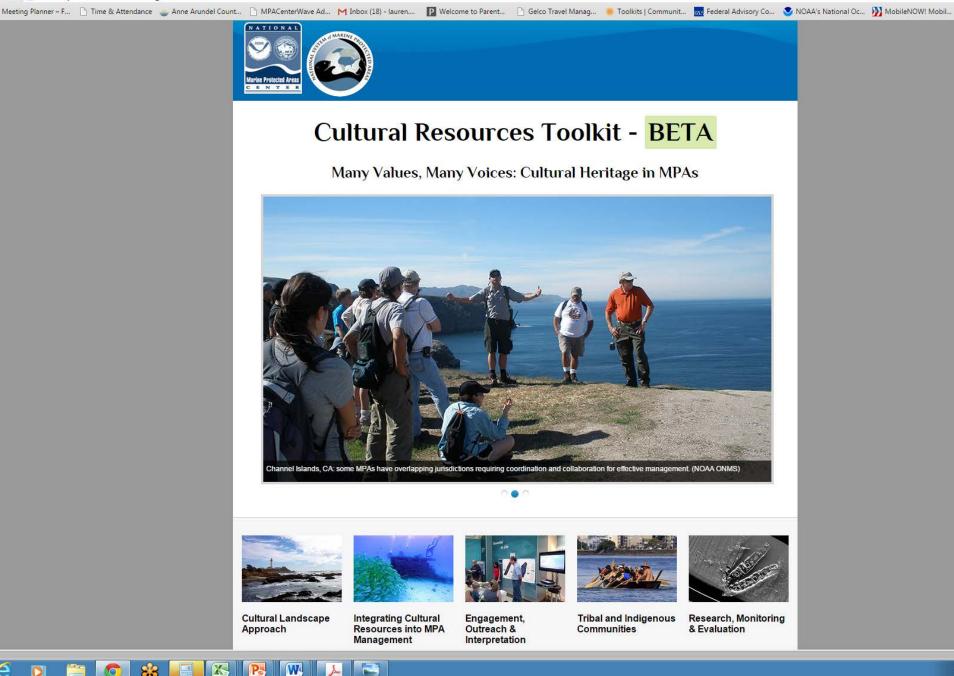
Photo credit: Gary Davis

Capacity Development

- Monthly webinar series for MPA and coastal managers and others
- Applying lessons learned across MPA programs internationally and nationally



X



Communications & Stakeholder Engagement

- Website continues to be a major resource for MPA issues (~170,000 hits/month)
- Developed new e-newsletter for more frequent contact with partners
- Expanding social media



Communications & Stakeholder Engagement

 Website update planned for summer/fall 2015



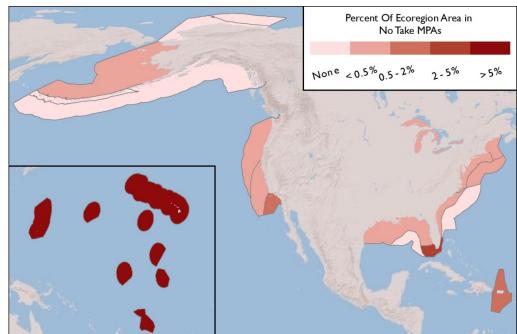
Communications & Stakeholder Engagement

- Key role of MPA FAC in advising NOAA and DOI
 - Recreation and tourism
 - Communications
 - Cultural Resources



Information and Tools

- MPA Inventory and analysis
- Developing visualization tools
- Developing classification systems and common terminology
- Ocean use mapping



Information and Tools

 Analysis of MPA Representativeness by ecoregion National Marine Protected Areas Center A collaboration between National Oceanic and Almospheric Administration and Department of the Interior



Representativeness of Marine Protected Areas of the United States







January 2015

MARINEPROTECTEDAREAS.NOAA.GOV

Information and Tools

- Survey of recreational uses at MPAs (in progress)
- Analysis of ocean use conflicts and compatibilities (in progress)
- Methodology for identifying Tribal Cultural Landscapes (in progress)



Policy/Strategy

- National System Framework
- Developing key messages and approaches on MPAs role in climate change mitigation and adaptation

National Marine Protected Areas Center A collaboration between National Oceanic and Atmospheric Administration and Department of the Interior



Framework for the National System of Marine Protected Areas of the United States of America





March 2015

MARINEPROTECTEDAREAS.NOAA.GOV

Engaging Internationally

- Follow up to 2014 World Parks Congress
- North American collaboration with Canada and Mexico
 - Blue carbon mapping and science
 - Marine Protected Areas
- Framework for a Pan-Arctic MPA Network (Arctic Council)
- Supporting US commitments under the Specially Protected Areas and Wildlife (SPAW) Protocol for Wider Caribbean



MPA Center Staff

- Lauren Wenzel, Acting Director
- Dr. Charles Wahle, Senior Scientist
- Dr. Robert Brock, Climate Change and Monitoring lead
- Dr. Mimi D'Iorio, GIS and Analysis lead
- Dr. Valerie Grussing, Cultural Resources Coordinator
- Gonzalo Cid, Capacity Development lead
- Joanne Flanders, Outreach lead

Questions?

