Marine Protected Areas in the U.S. Arctic

Information from NOAA's MPA Inventory

Mimi D'Iorio NOAA MPA Center

NOAA Definition of MPA

	Key Term	Definition		
✓ Area		For natural heritage and cultural heritage MPAs, the site's authority must clearly state its intent to provide permanent protection. This definition recognizes that subsequent to establishment, MPA designation and leve of protection may change for various reasons, including natural disasters that may destroy or alter resources or changes in societal values. Should any of these changes occur, the status of the MPA relative to the nation		
✓ Marine	Lasting	system could be re-evaluated. Sites and/or protections that must have a specific legislative or other administrative action to be decommissioned shall be considered to have been established with the intent to provide permanent protection. This would include for example sites that have a requirement for periodic requert contracted on avaluation of		
✓ Reserved		 This would include, for example, sites that have a requirement for periodic renewal contingent on evaluation of effectiveness, with no specified expiration date. For sustainable production MPAs, the site must be established with the intent at the time of designation to provide, at a minimum, the duration of protection necessary to achieve the mandated long-term sustainable 		
✓ Lasting		For all MPAs, the site must provide the same level and type of protection at a fixed location and fixed and regular period of any duration during a year.		
✓ Protection	Protection	Must have existing laws or regulations that are designed and applied to afford the site with increased protection for part or all of the natural and submerged cultural resources therein for the purpose of maintaining or enhancing the lasting conservation of these resources, beyond any general protections that apply outside the site.		
		Application of this criterion would exclude restricted areas that are established for purposes other than conservation. The term would not include, for example, areas closed for navigational safety, areas closed to safeguard modern human-made structures (e.g., submarine cable no-anchor zones), polluted shellfish-bed closure areas, areas closed to avoid fishing gear conflicts, and areas subject to area-based regulations that are established solely to limit fisheries by quota management or to facilitate enforcement.		

MPAs by Conservation Focus



Natural Heritage: MPAs or zones established and managed wholly or in part to sustain, conserve, restore, and understand the protected area's natural biodiversity, populations, communities, habitats, and ecosystems; the ecological and physical processes upon which they depend; and, the ecological services, human uses and values they provide to this and future generations.

Examples: Natural Heritage MPAs include most national marine sanctuaries, national parks, national wildlife refuges, and many state MPAs.



Cultural Heritage: MPAs or zones established and managed wholly or in part to protect and understand the legacy of physical evidence and intangible attributes of a group or society which is inherited and maintained in the present and bestowed for the benefit of future generations. *Examples: Cultural Heritage MPAs include some national marine sanctuaries, national and state parks, and national historic monuments.*



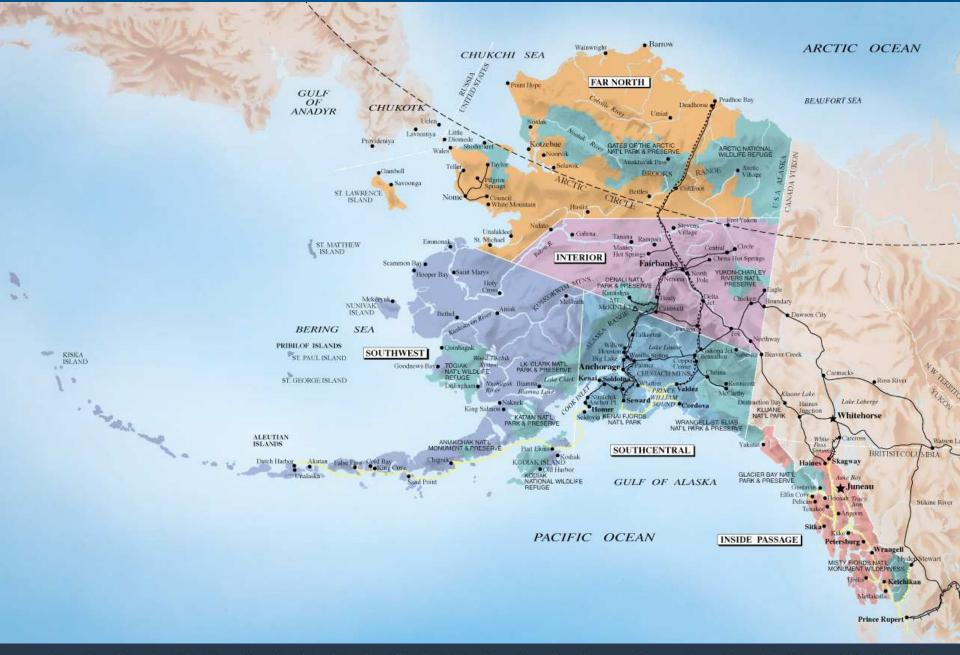
Sustainable Production: MPAs or zones established and managed wholly or in part with the explicit purpose of supporting the continued extraction of renewable living resources (such as fish, shellfish, plants, birds, or mammals) that live within the MPA, or that are exploited elsewhere but depend upon the protected area's habitat for essential aspects of their ecology or life history (feeding, spawning, mating, or nursery grounds).

Examples: Sustainable Production MPAs include some national wildlife refuges and many federal and state fisheries areas, including those established to recover over-fished stocks, protect by-catch species, or protect essential fish habitats.

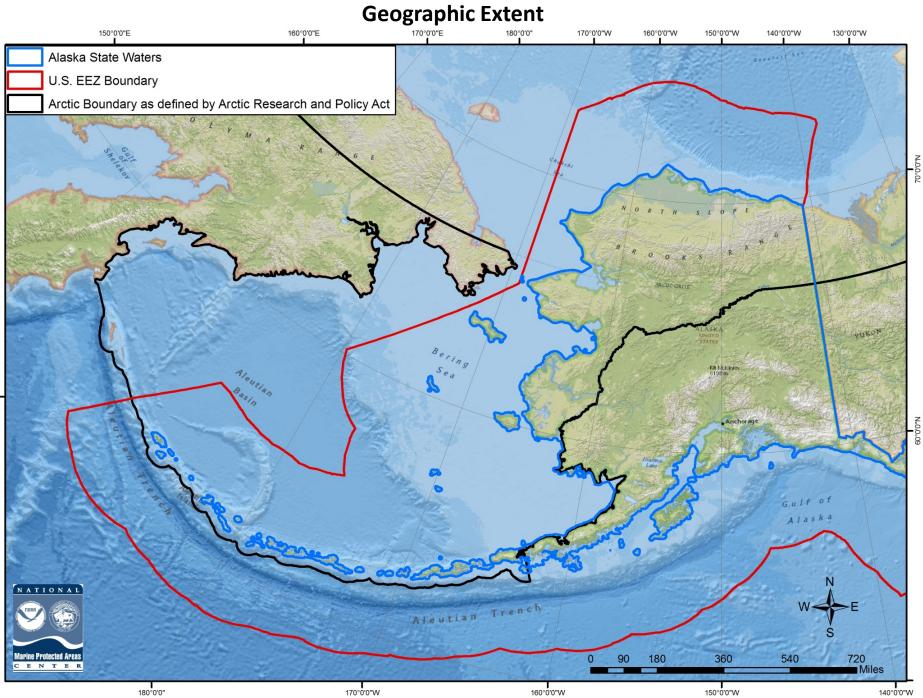
MPA Inventory Data

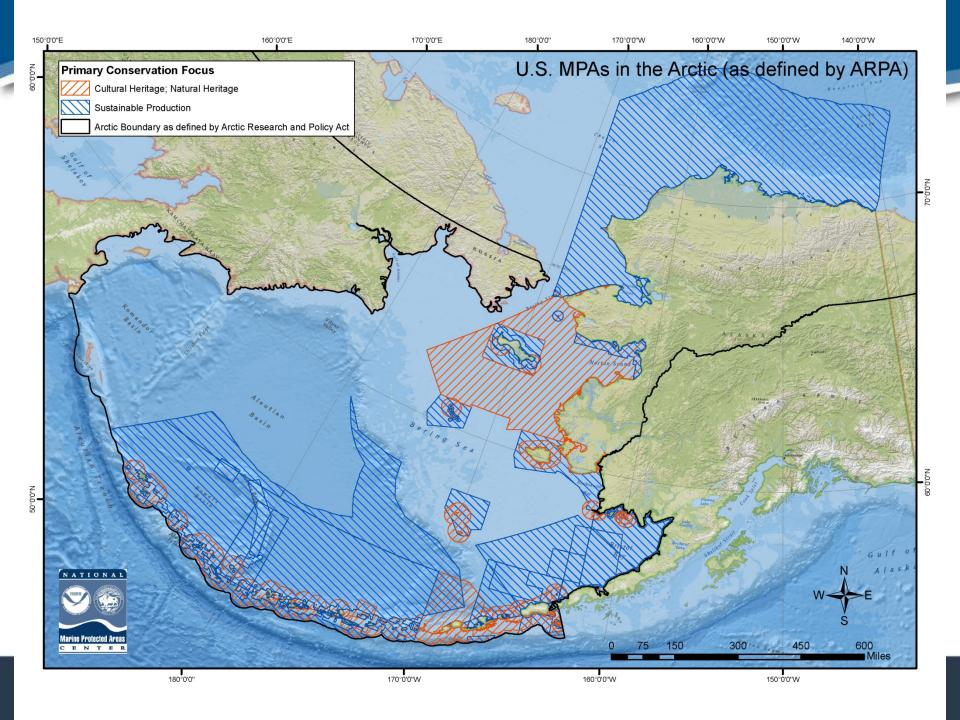
- Site Name
- Management Agency
- Level of Government
- Level of Protection
- Marine Area
- Year Established
- Permanence
- Constancy
- Scale of Protection
- Primary Conservation Focus
- Fishing Restrictions

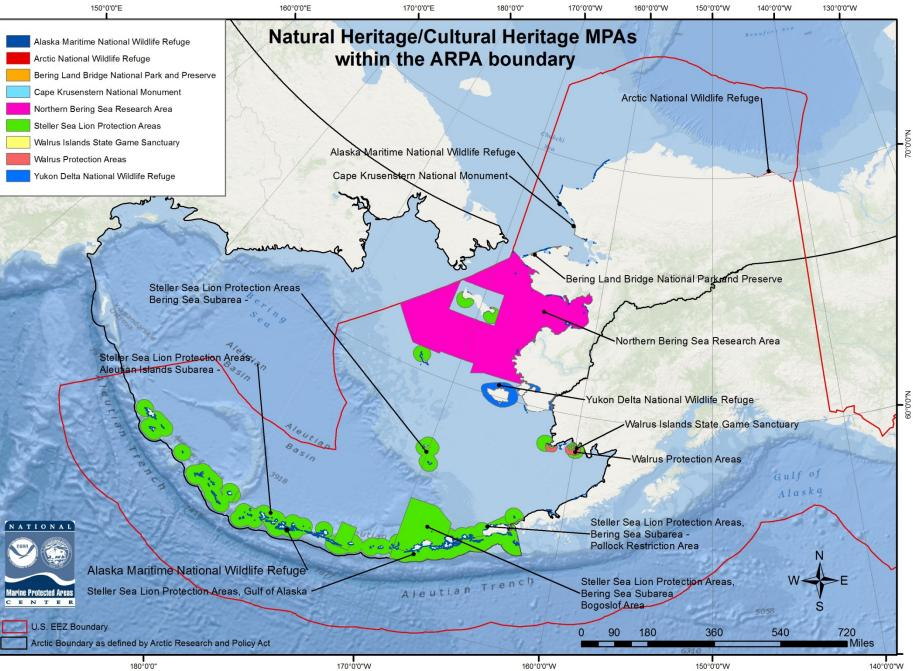
- Walrus Islands State Game Sanctuary
- Alaska Department of Fish and Game
- State
- Zoned w/No Take Areas
- 750 sq km
- > 1989
- Permanent
- Year-round
- Focal Resource
- Sustainable Production
- Commercial Fishing Restricted

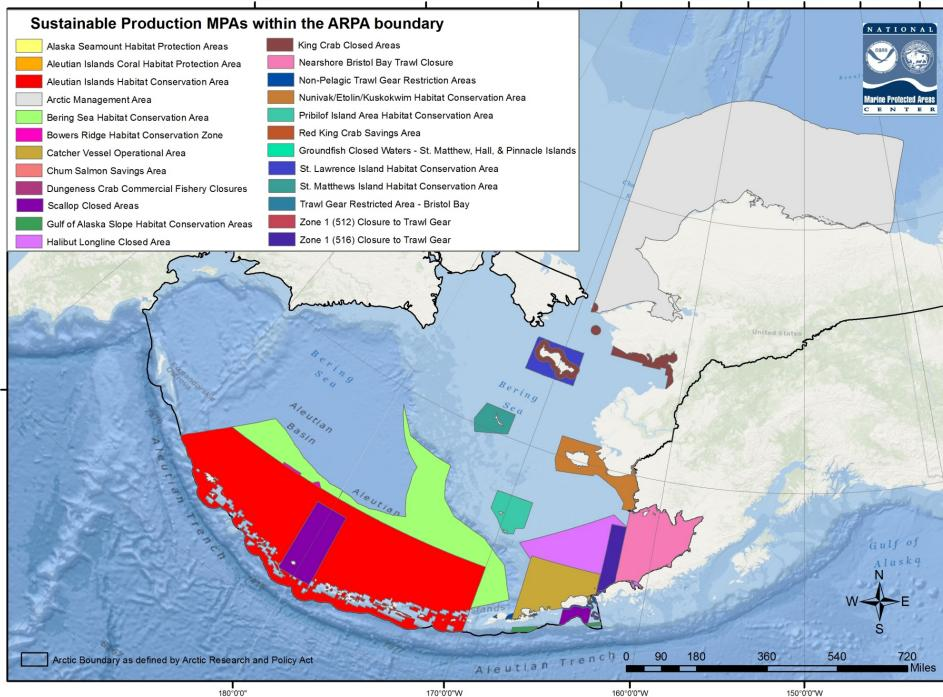


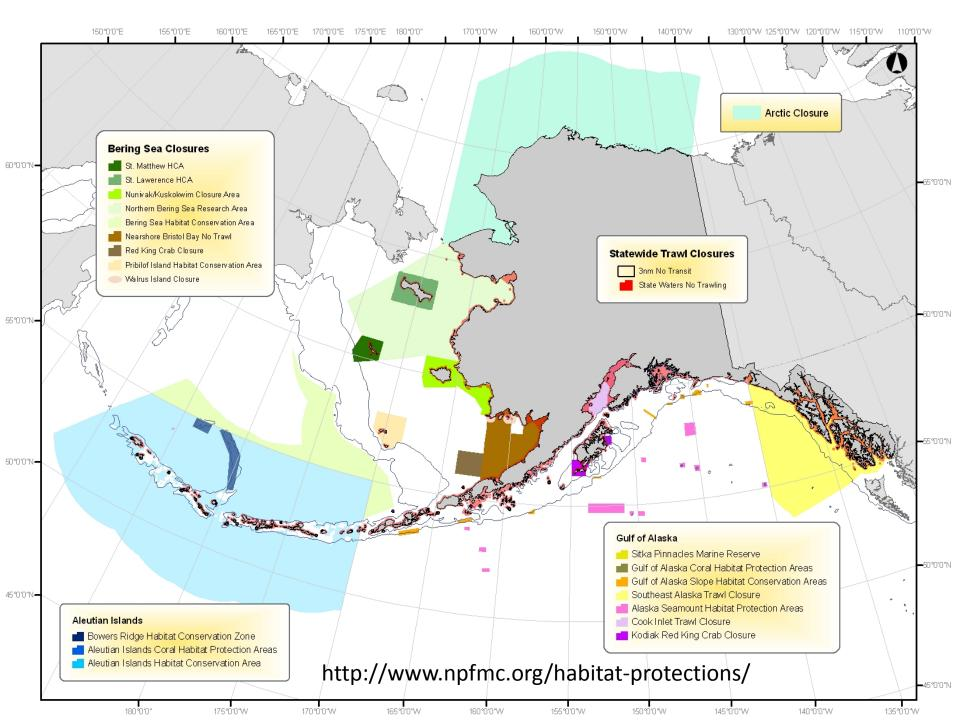
MARINEPROTECTEDAREAS.NOAA.GOV











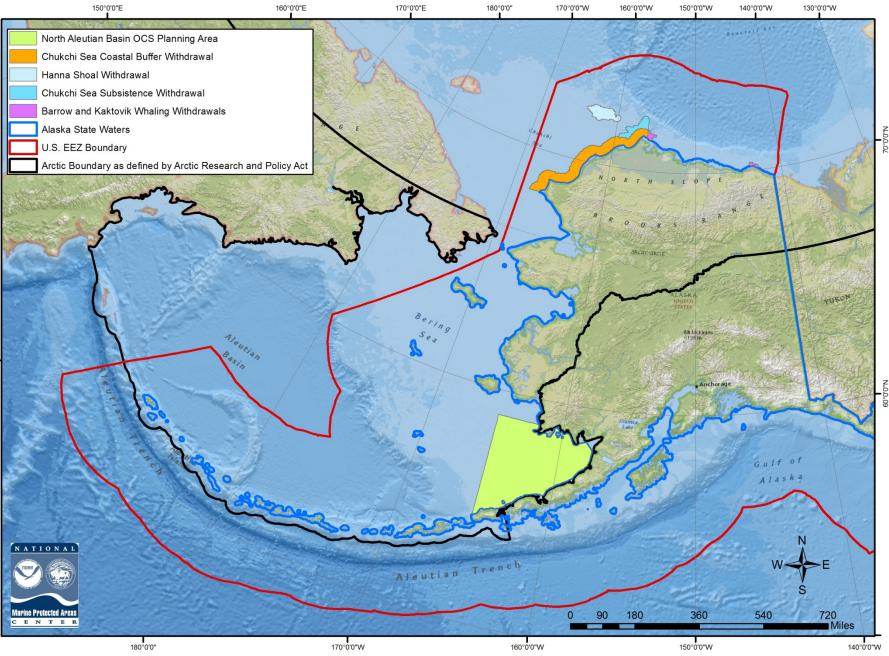
Natural and Cultural Heritage

	Level of		Marine Area	Level of	Primary Conservation
MPA Name	Government	Management Agency	(km2)	Protection	Focus
			()	Uniform Multiple	
Cape Krusenstern National Monument	Federal	National Park Service	36	Use	Cultural Heritage
				Uniform Multiple	
Alaska Maritime National Wildlife Refuge	Federal	U.S. Fish and Wildlife Service	595	Use	Natural Heritage
				Uniform Multiple	
Arctic National Wildlife Refuge	Federal	U.S. Fish and Wildlife Service	407	Use	Natural Heritage
				Uniform Multiple	
Bering Land Bridge National Park and Preserve	Federal	National Park Service	358	Use	Natural Heritage
		National Marine Fisheries		Uniform Multiple	
Northern Bering Sea Research Area	Federal	Service	217,834	Use	Natural Heritage
Steller Sea Lion Protection Areas, Aleutian Islands Subarea					
- Groundfish, Pollock, Pacific Cod, and Atka Mackerel		National Marine Fisheries		Zoned Multiple	
Closures	Federal	Service	96,403	Use	Natural Heritage
Steller Sea Lion Protection Areas, Aleutian Islands Subarea		National Marine Fisheries		Uniform Multiple	
- Seguam Foraging Area	Federal	Service	7,282	Use	Natural Heritage
Steller Sea Lion Protection Areas, Bering Sea Subarea -		National Marine Fisheries		Zoned Multiple	
Bogoslof Area	Federal	Service	36,862	Use	Natural Heritage
Steller Sea Lion Protection Areas, Bering Sea Subarea -					
Groundfish, Pollock, Pacific Cod, and Atka Mackerel		National Marine Fisheries		Zoned Multiple	
Closures	Federal	Service	41,001	Use	Natural Heritage
Steller Sea Lion Protection Areas, Bering Sea Subarea -		National Marine Fisheries		Uniform Multiple	
Pollock Restriction Area	Federal	Service	5,350	Use	Natural Heritage
Steller Sea Lion Protection Areas, Gulf of Alaska - Atka		National Marine Fisheries		Uniform Multiple	
Mackerel Closure	Federal	Service	32,686	Use	Natural Heritage
Steller Sea Lion Protection Areas, Gulf of Alaska -		National Marine Fisheries		Zoned Multiple	
Groundfish, Pollock, and Pacific Cod Closures	Federal	Service	17,727	Use	Natural Heritage
		National Marine Fisheries		Uniform Multiple	
Walrus Protection Areas	Federal	Service	3,234	Use	Natural Heritage
				Uniform Multiple	
Yukon Delta National Wildlife Refuge	Federal	U.S. Fish and Wildlife Service	11,882	Use	Natural Heritage
		Alaska Department of Fish and		Zoned with No-	
Walrus Islands State Game Sanctuary	State	Game	743	take Areas	Natural Heritage

Other MPAs

			Marine		
	Level of		Area	Level of	Primary Conservation
Area Name	Government	Management Agency	(km2)	Protection	Focus
				Uniform Multiple	
Alaska Seamount Habitat Protection Areas	Federal	National Marine Fisheries Service	18,238	Use	Sustainable Production
				Uniform Multiple	
Aleutian Islands Coral Habitat Protection Area	Federal	National Marine Fisheries Service	371	Use	Sustainable Production
				Uniform Multiple	
Aleutian Islands Habitat Conservation Area	Federal	National Marine Fisheries Service	954,394	Use	Sustainable Production
				Uniform Multiple	
Arctic Management Area	Federal	National Marine Fisheries Service	497,614	Use	Sustainable Production
Barrow Whaling Withdrawal*	Federal	Bureau of Ocean Energy Management	942	Multiple Use	Natural Heritage
				Uniform Multiple	
Bering Sea Habitat Conservation Area	Federal	National Marine Fisheries Service	157,558	Use	Sustainable Production
				Uniform Multiple	
Bowers Ridge Habitat Conservation Zone	Federal	National Marine Fisheries Service	18,109	Use	Sustainable Production
				Uniform Multiple	
Catcher Vessel Operational Area	Federal	National Marine Fisheries Service	50,739	Use	Sustainable Production
	Federal		24.054		Networklassite
Chukchi Sea Coastal Buffer Withdrawal*	Federal	Bureau of Ocean Energy Management	34,851	Multiple Use	Natural Heritage
Chukchi Sea Subsistence Withdrawal*	Federal	Bureau of Ocean Energy Management	4,716	Multiple Use	Natural Heritage
				Uniform Multiple	
Chum Salmon Savings Area	Federal	National Marine Fisheries Service	17,555	Use	Sustainable Production
				Uniform Multiple	
Dungeness Crab Commercial Fishery Closures	State	Alaska Department of Fish and Game	1,018	Use	Sustainable Production
Groundfish Closed Waters - St. Matthew, Hall,				Uniform Multiple	
& Pinnacle Islands	State	Alaska Department of Fish and Game	1,132	Use	Sustainable Production
Gulf of Alaska Slope Habitat Conservation				Uniform Multiple	
Areas	Federal	National Marine Fisheries Service	7,224	Use	Sustainable Production
				Uniform Multiple	
Halibut Longline Closed Area	Federal	National Marine Fisheries Service	122,311	Use	Sustainable Production
Hanna Shoal Withdrawal*	Federal	Bureau of Ocean Energy Management	6,619	Multiple Use	Natural Heritage
			1,5-0		
	Federal	Dimension of Ocean Engine Management	404	NAULA LINA	Nich. weld Liewite e.e.

	Level of		Marine Area	Level of	Primary Conservation
Area Name	Government	Management Agency	(km2)	Protection	Focus
King Crab Closed Areas	State	Alaska Department of Fish and Game	23,746	Zoned Multiple Use	Sustainable Production
King Crab Closed Areas - St. Matthews, Hall and	State	Alaska Department of Hish and Gume	23,740	Uniform Multiple	Sustainable Froduction
Pinnacles Islands	State	Alaska Department of Fish and Game	1,132	Use	Sustainable Production
Nearshore Bristol Bay Trawl Closure	Federal	National Marine Fisheries Service	64,945	Zoned Multiple Use	Sustainable Production
Non-Pelagic Trawl Gear Restriction Area - Alaska	State	Alaska Dapartment of Fish and Camp	17 496	Uniform Multiple	Custainable Draduction
Peninsula	State	Alaska Department of Fish and Game	17,486	Use	Sustainable Production
Non-Pelagic Trawl Gear Restriction Area - Eastern Aleutian Islands	State	Alaska Department of Fish and Game	2,483	Uniform Multiple Use	Sustainable Production
Aleutian Islanus	State	Alaska Department of Fish and Game	2,405	036	Sustainable Froduction
North Aleutian Basin OCS Planning Area*	Federal	Bureau of Ocean Energy Management	135,360	Multiple Use	Natural Heritage
Nunivak/Etolin/Kuskokwim Habitat Conservation				Uniform Multiple	
Area	Federal	National Marine Fisheries Service	33,023	Use	Sustainable Production
				Uniform Multiple	
Pribilof Island Area Habitat Conservation Area	Federal	National Marine Fisheries Service	19,276	Use	Sustainable Production
			40.000		
Red King Crab Savings Area	Federal	National Marine Fisheries Service	13,680	Zoned Multiple Use	Sustainable Production
Coollan Classed August, Fastern Algustian Islands	Chata	Alaska Danautusant of Fish and Course	2 402	Uniform Multiple	Custoine ble Dreduction
Scallop Closed Areas - Eastern Aleutian Islands	State	Alaska Department of Fish and Game	2,483	Use	Sustainable Production
Scallop Closed Areas - Eastern Bering Sea	State	Alaska Department of Fish and Game	98,708	Uniform Multiple Use	Sustainable Production
Scaliop Closed Areas - Lastern bernig Sea	State	Alaska Department of Fish and Game	98,708	Uniform Multiple	Sustainable Froduction
Scallop Closed Areas - Petrel Bank	State	Alaska Department of Fish and Game	44,542	Use	Sustainable Production
Scallop Closed Areas - Western Bering Sea /			1.1,0 1	Uniform Multiple	
Aleutian Islands	State	Alaska Department of Fish and Game	44,541	Use	Sustainable Production
Scallop Closed Areas - Westward Gulf, South Alaska		· · · · · · · · · · · · · · · · · · ·		Uniform Multiple	
Peninsula	State	Alaska Department of Fish and Game	31,039	Use	Sustainable Production
				Uniform Multiple	
St. Lawrence Island Habitat Conservation Area	Federal	National Marine Fisheries Service	24,136	Use	Sustainable Production
				Uniform Multiple	
St. Matthews Island Habitat Conservation Area	Federal	National Marine Fisheries Service	14,953	Use	Sustainable Production
	_			Uniform Multiple	
Trawl Gear Restricted Area - Bristol Bay	State	Alaska Department of Fish and Game	20,743	Use	Sustainable Production
7	E.J. J		26.027	Uniform Multiple	Custoinable D. J. H.
Zone 1 (512) Closure to Trawl Gear	Federal	National Marine Fisheries Service	26,937	Use	Sustainable Production
Zone 1 (516) Closure to Trawl Gear	Federal	National Marine Fisheries Service	16,940	Uniform Multiple Use	Sustainable Production



-

Talking Points

- 45 U.S. MPAs in ARPA (based on MPAC definition)
- 15 Natural Heritage MPAs (14)/Cultural Heritage (1) MPAs
- 30 'Other Measure MPAs' (aka Sustainable Production MPAs in U.S.)
- SP MPAs 1.3 million sq km / NHCH 430,000 sq km
- Some overlap between NHCH & SP
- MPAs cover 1.6 million sq km total in ARPA
- Not included in stats are also 6 BOEM Leasing Withdrawals (2015)
- No 'no-take' in ARPA with possible exception of parts of Walrus Island Game Sanctuary (no access without permit zones)
- Includes coastal MPAs (e.g. ANWR) with limited marine area